

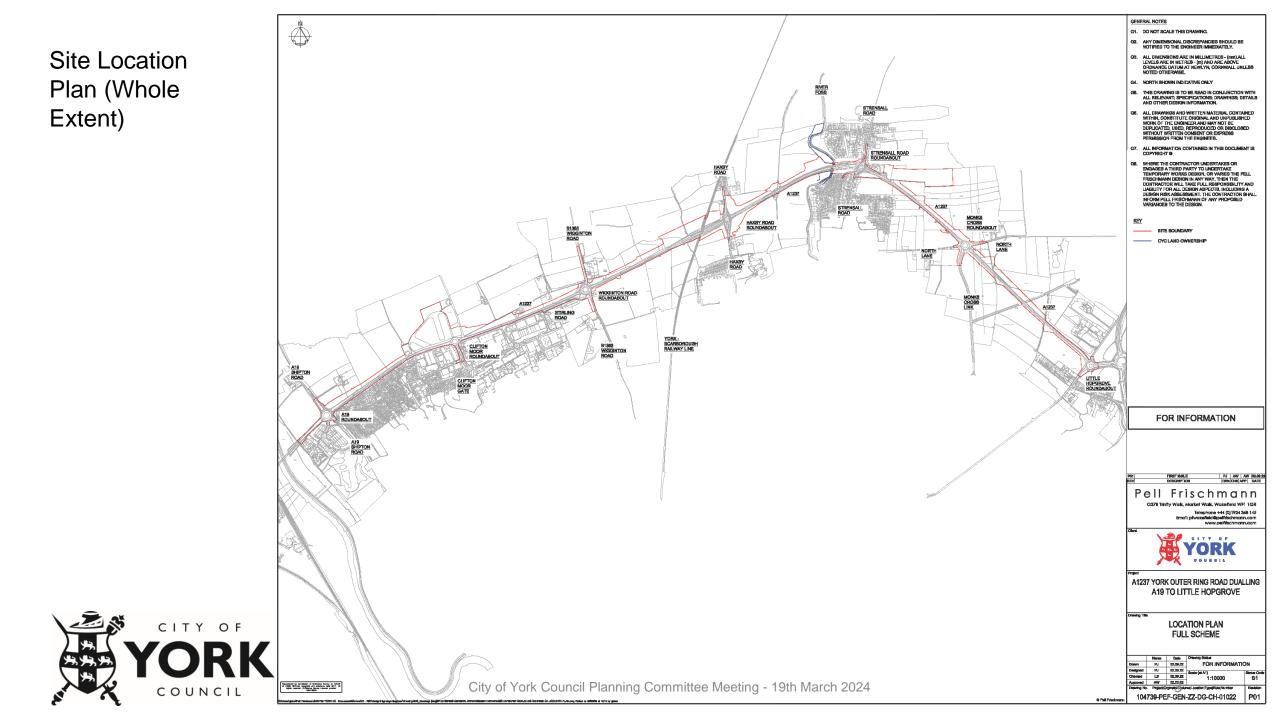
## Planning Committee A

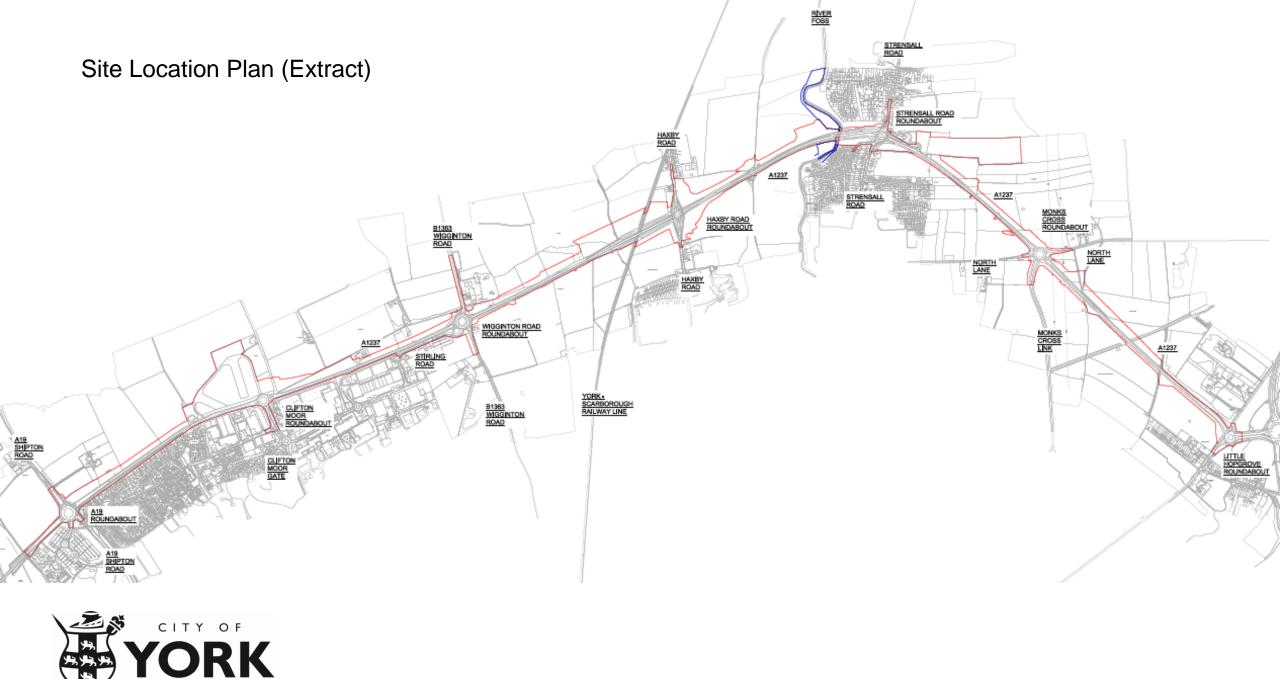
To be held on 19th March 2024

## 22/02020/FULM – A1237 York Outer Ring Road, A19 Roundabout up to and including Little Hopgrove Roundabout, York

Improvements to the A1237 York Outer Ring Road including dualling of existing carriageway, improvements to roundabouts, provision of 5.1km shared use cycle and pedestrian route, signalised crossing facilities for active travel users, 2no. overbridges and no.6 underpasses for pedestrians and cyclists with ancillary development including sustainable drainage measures, flood compensatory storage areas, woodland planting/landscaping, habitat creation, noise barriers, revised field accesses, associated infrastructure and earthworks







COUNCIL



A1237/A19 Junction (Google Earth)





CITY OF YORK COUNCIL A1237/Clifton Moor Gate Junction (Google Earth)





A1237/Wigginton Road Junction (Google Earth)





A1237/Haxby Road Junction (Google Earth)





A1237/Strensall Road Junction (Google Earth)





A1237/North Lane/Monks Cross Link Junction (Google Earth)



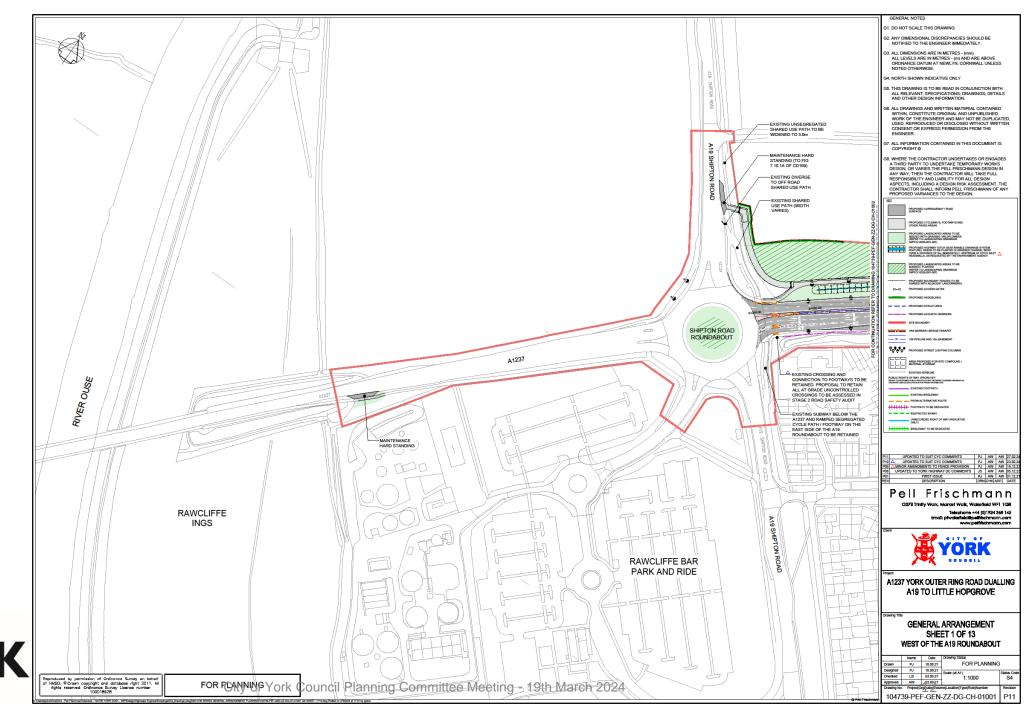


A1237/Malton Road/Little Hopgrove Junction (Google Earth)

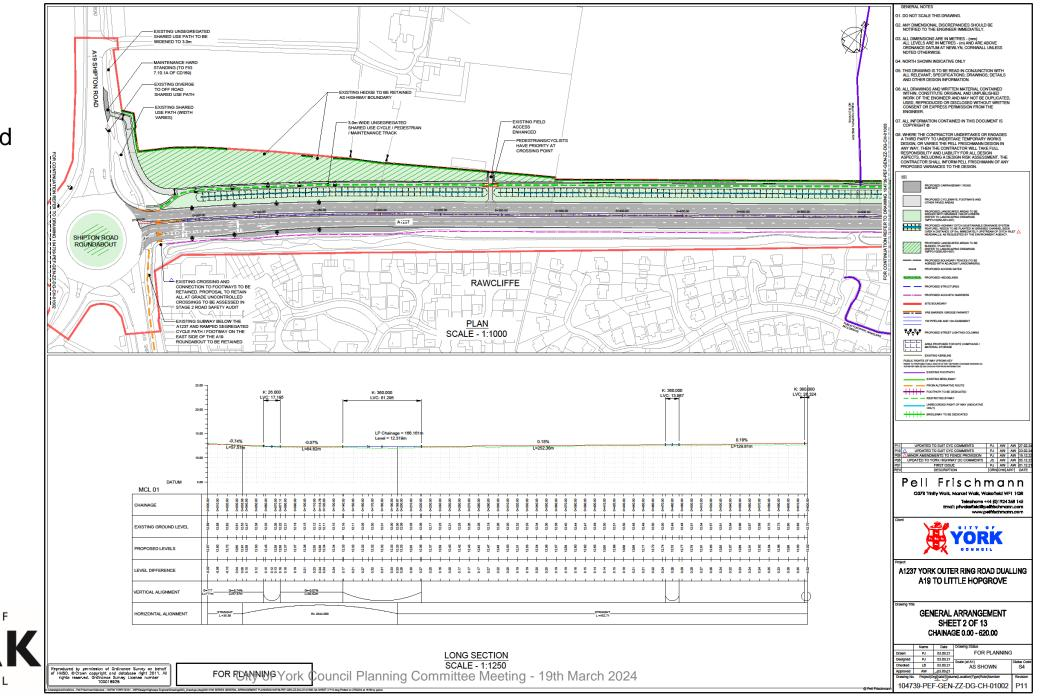
General Arrangement Sheet 1 – A19 Junction and Land West of A19 Junction

CITY OF

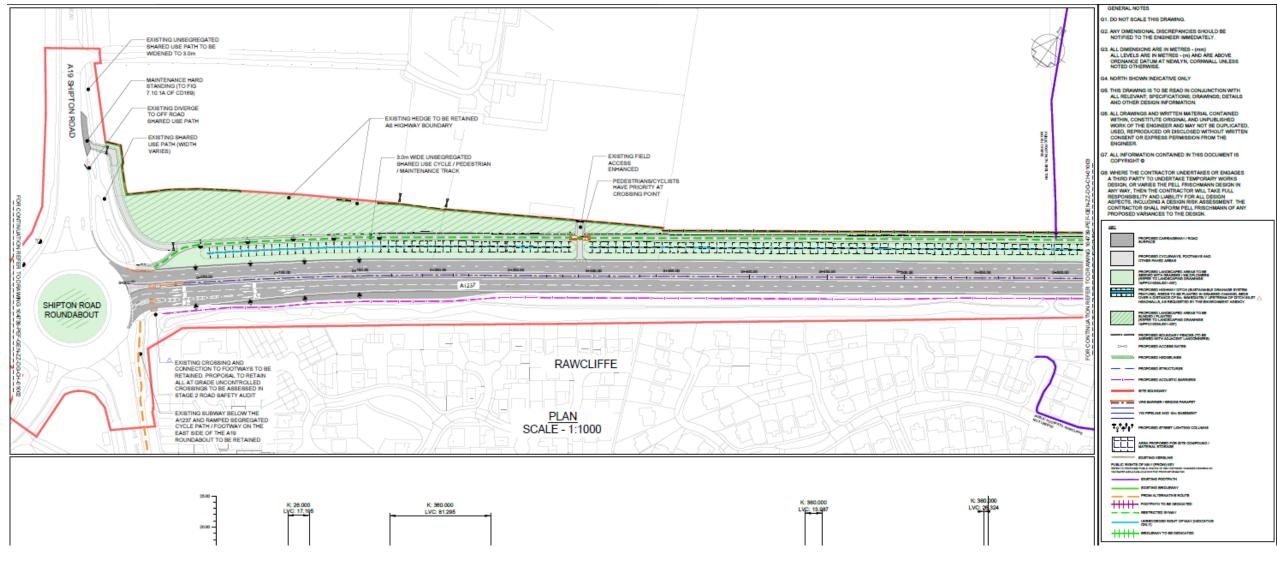
COUNCIL



General Arrangement Sheet 2 – A19 Junction and Land East of A19 Junction



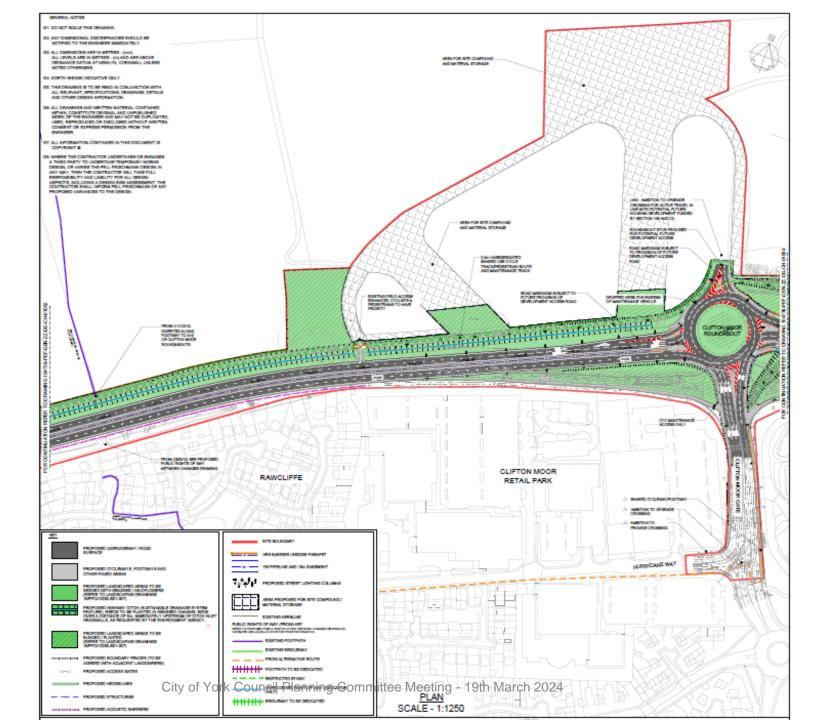




General Arrangement Sheet 2 (Extract) – A19 Junction and Land East of A19 Junction

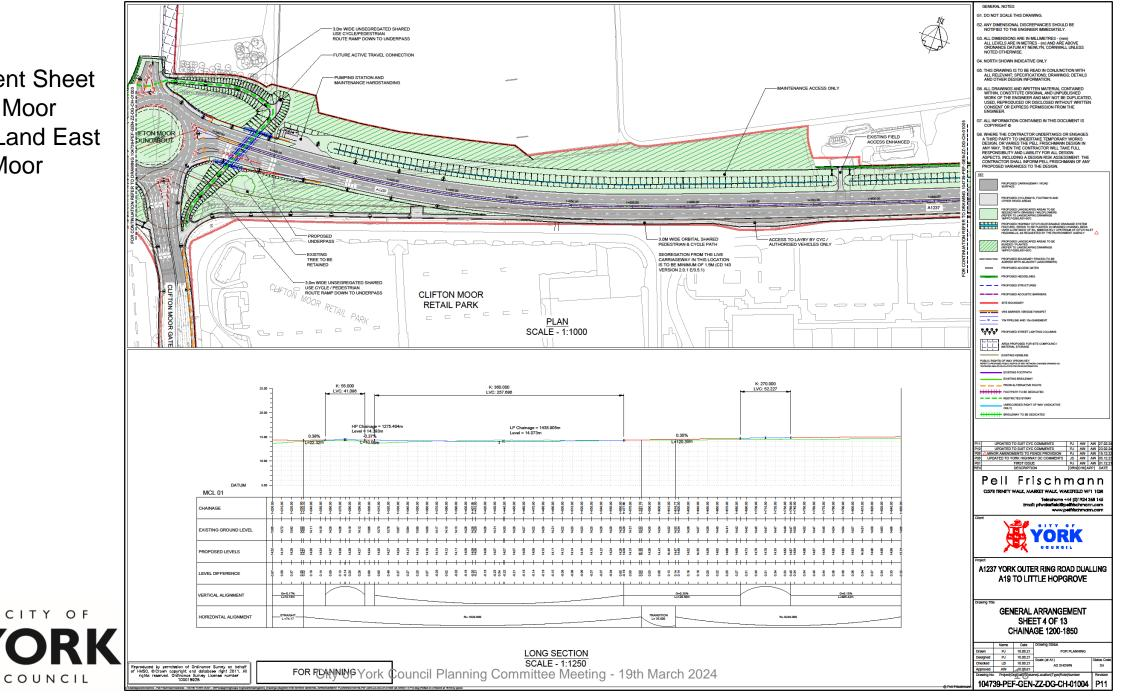


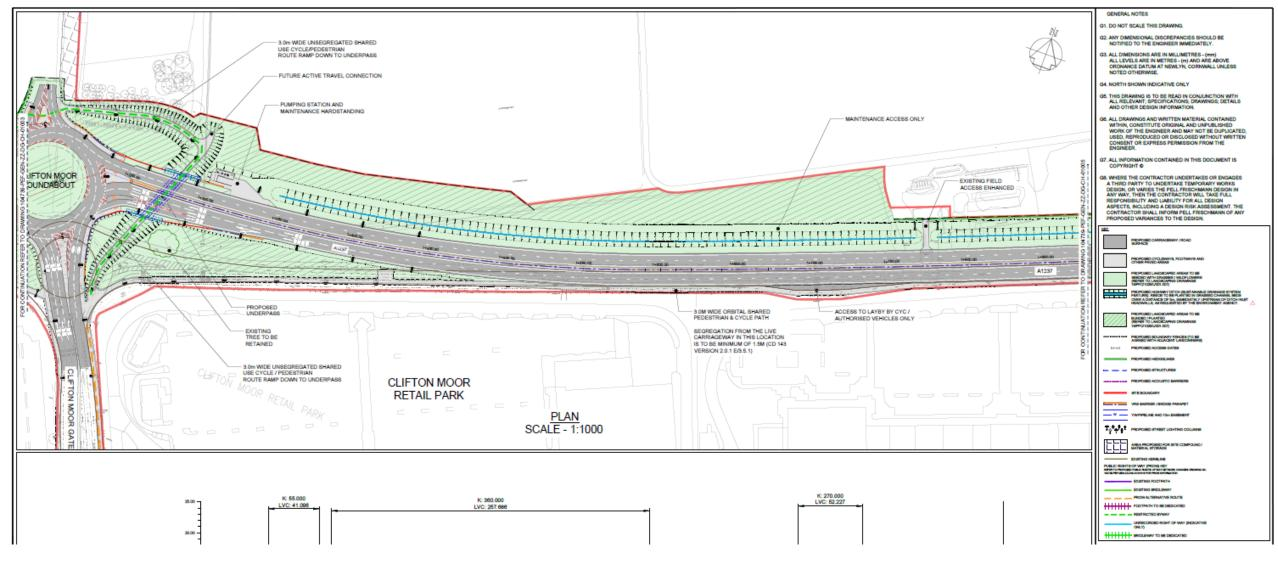
## General Arrangement Sheet 3 (Extract) – Land West of Clifton Moor Gate Junction





General Arrangement Sheet 4 – Clifton Moor Gate and Land East of Clifton Moor Gate

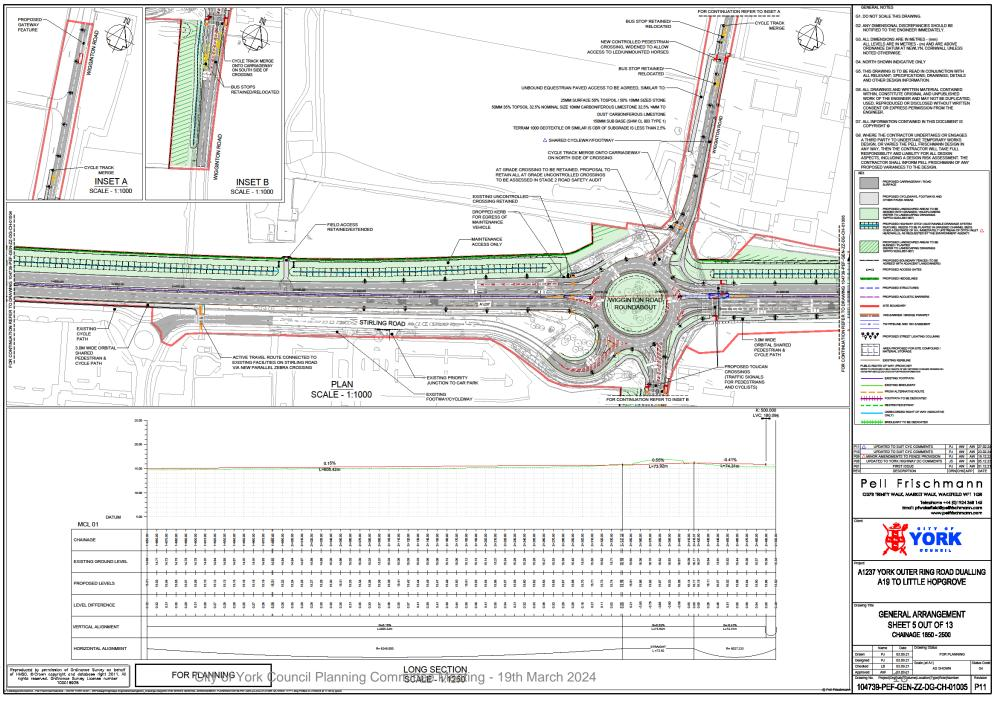




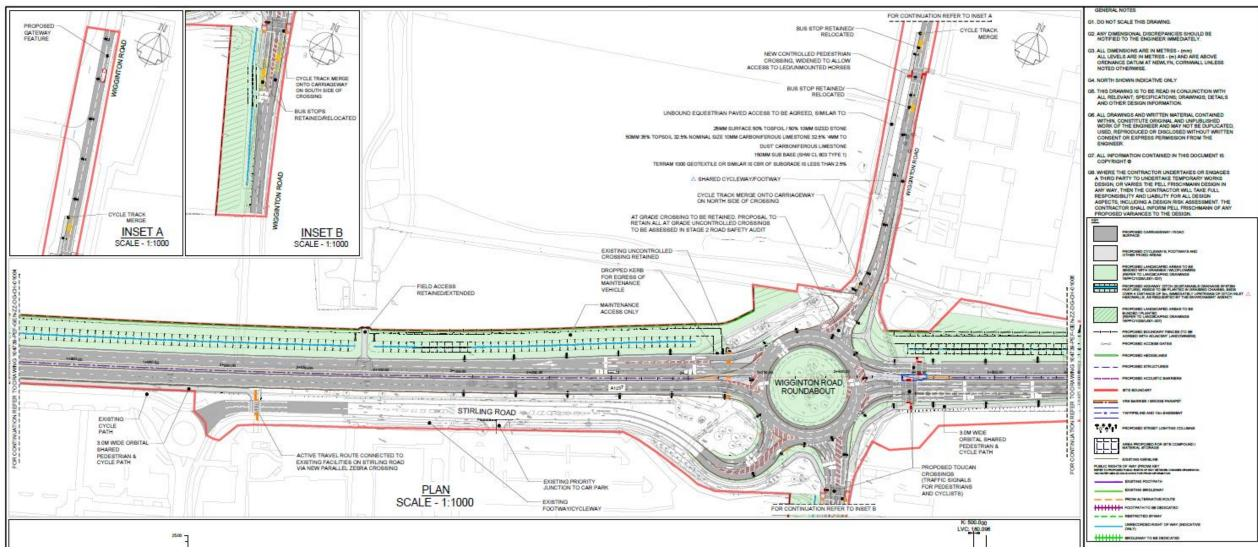
General Arrangement Sheet 4 (Extract) – Clifton Moor Gate and Land East of Clifton Moor Gate



General Arrangement Sheet 5 – Wigginton Road Junction and Land West of Wigginton Road Junction







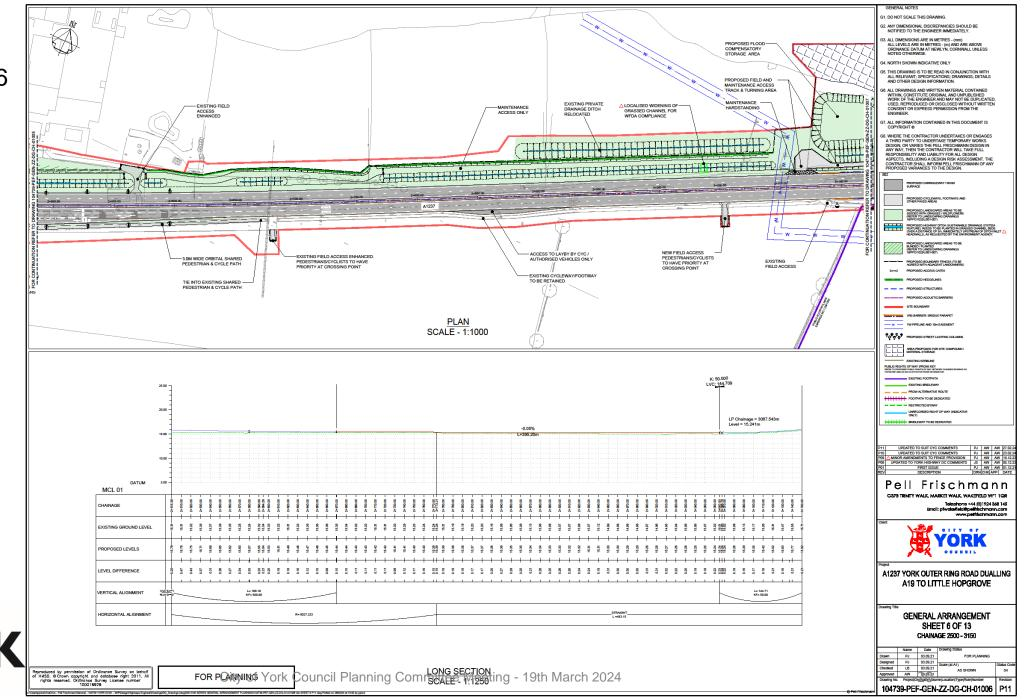
General Arrangement Sheet 5 (Extract) – Wigginton Road Junction and Land West of Wigginton Road Junction

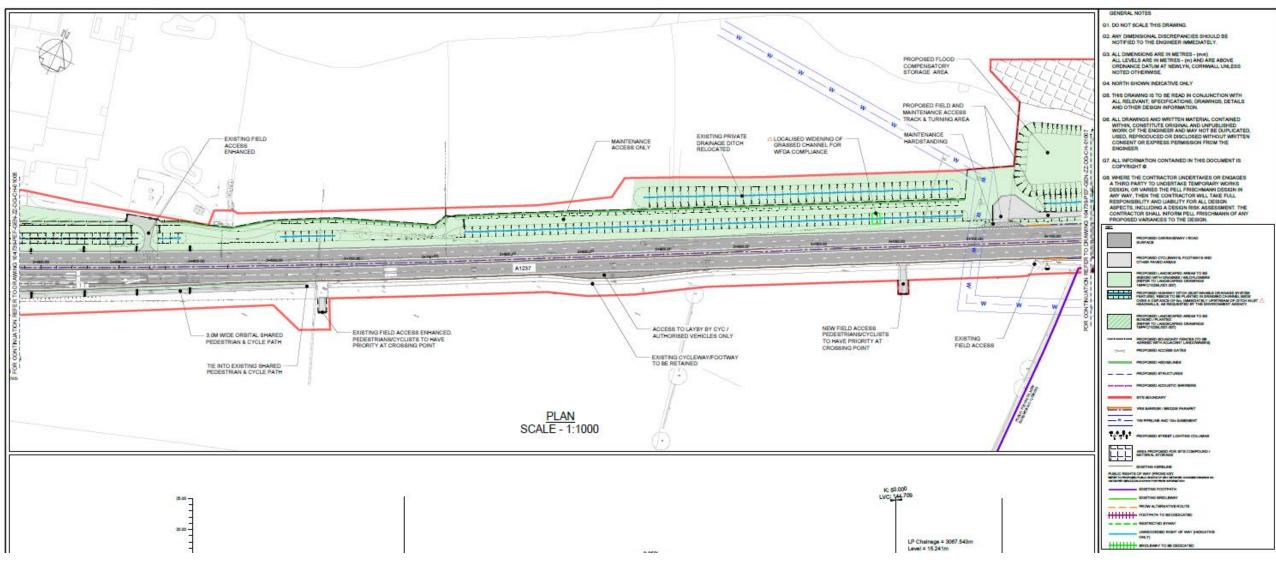


General Arrangement Sheet 6 – Land East of Wigginton Road and West of Haxby Road Junctions

CITY OF

COUNCIL

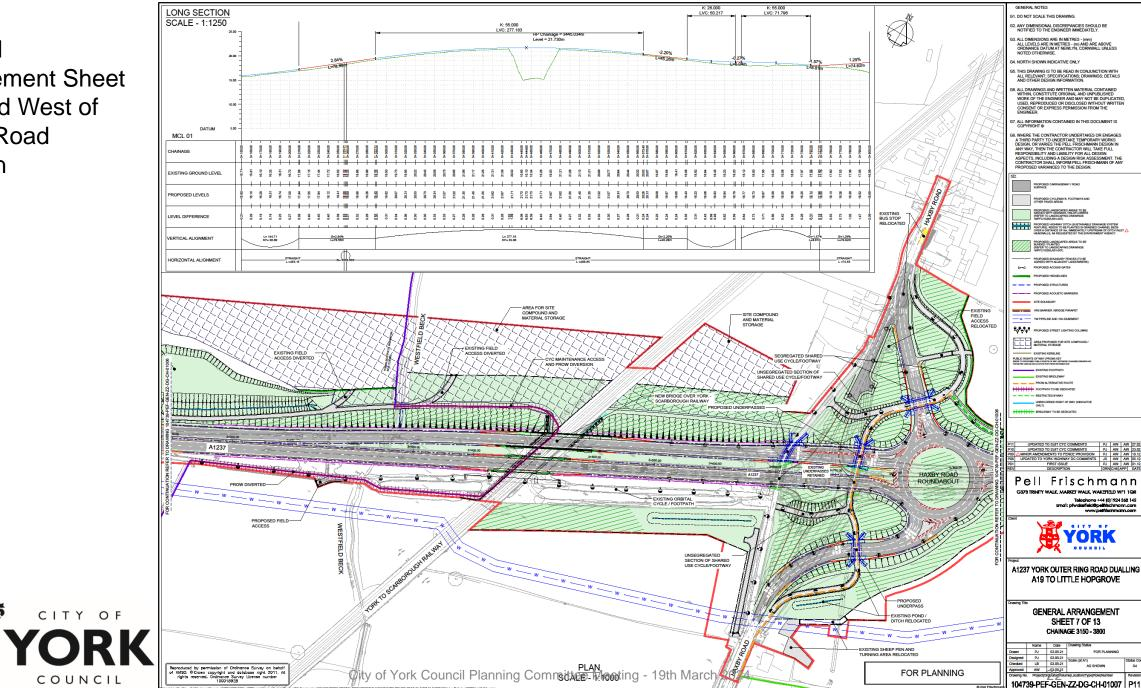


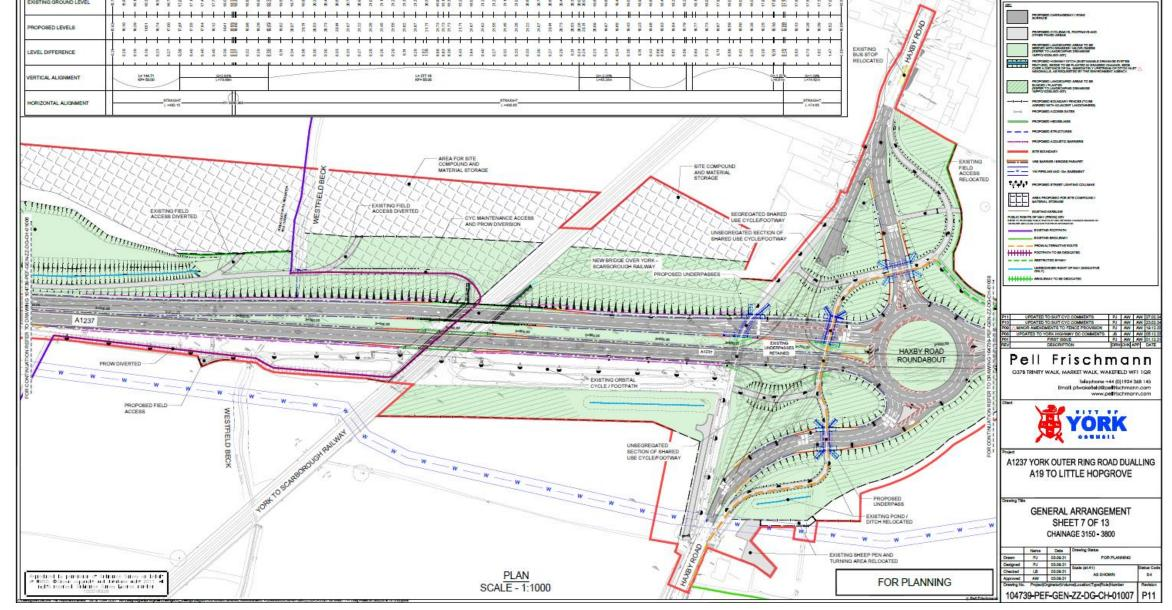


General Arrangement Sheet 6 (Extract) – Land East of Wigginton Road and West of Haxby Road Junctions



General Arrangement Sheet 7 – Land West of Haxby Road Junction

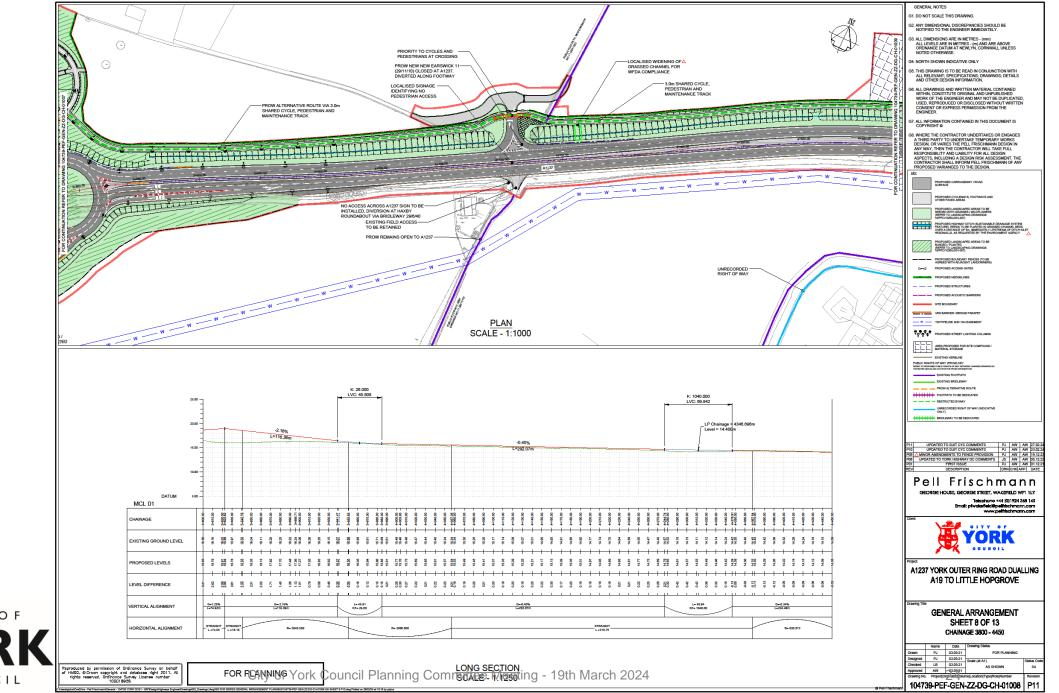




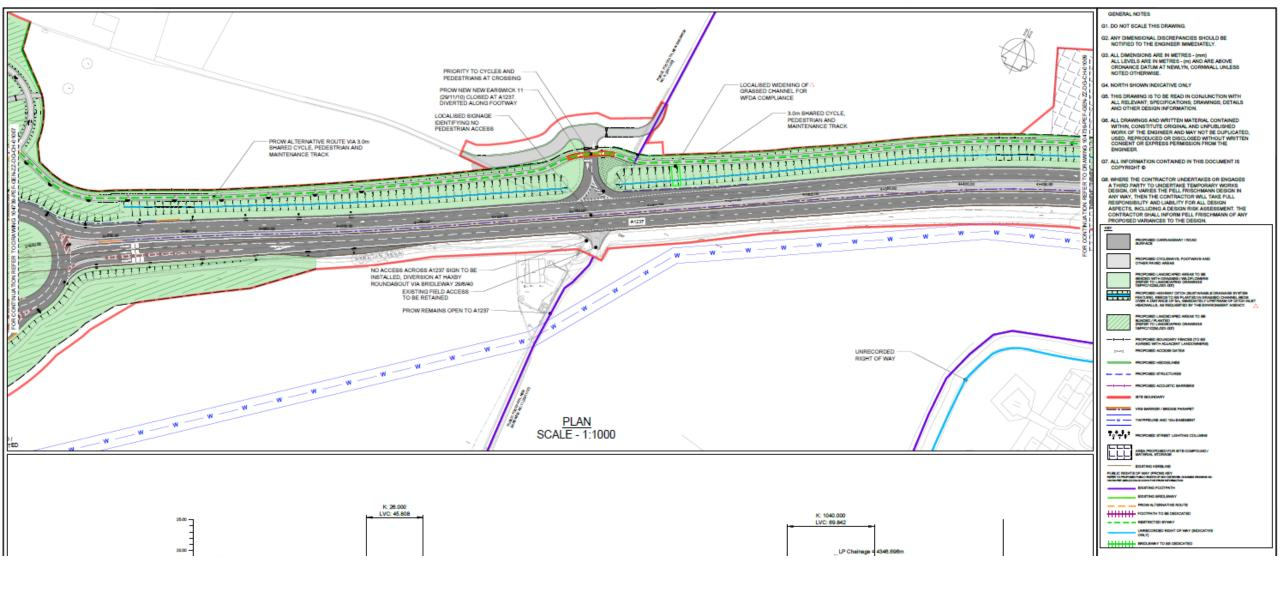


General Arrangement Sheet 7 (Extarct) – Land West of Haxby Road Junction

General Arrangement Sheet 8 – Land East of Haxby Road Junction



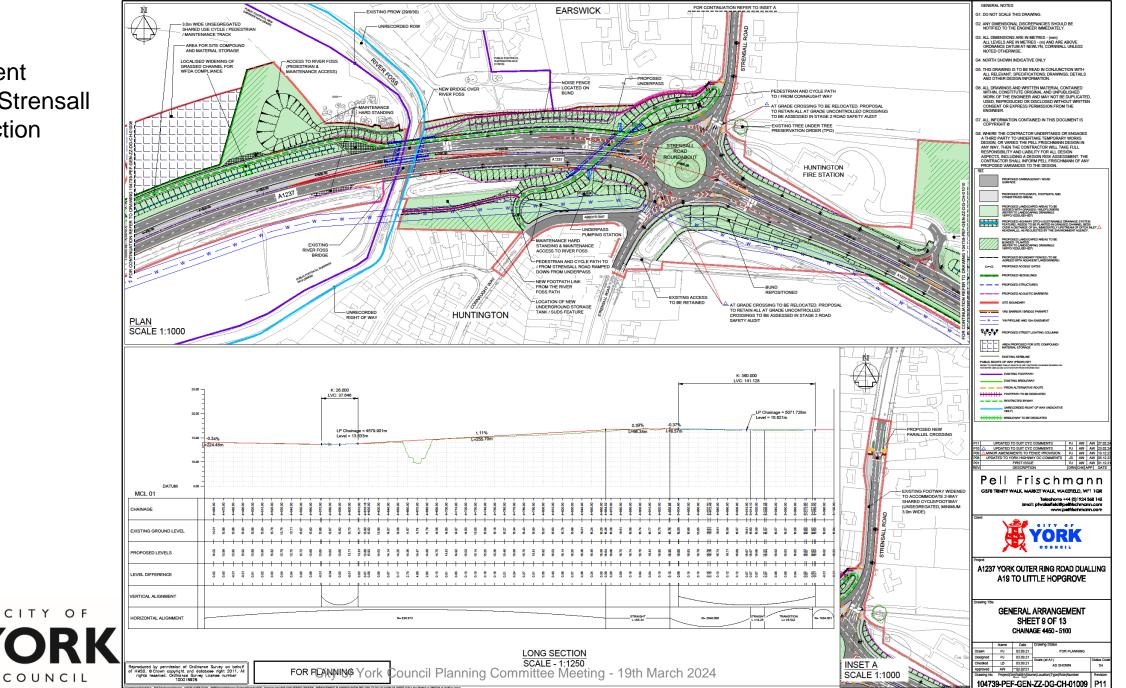


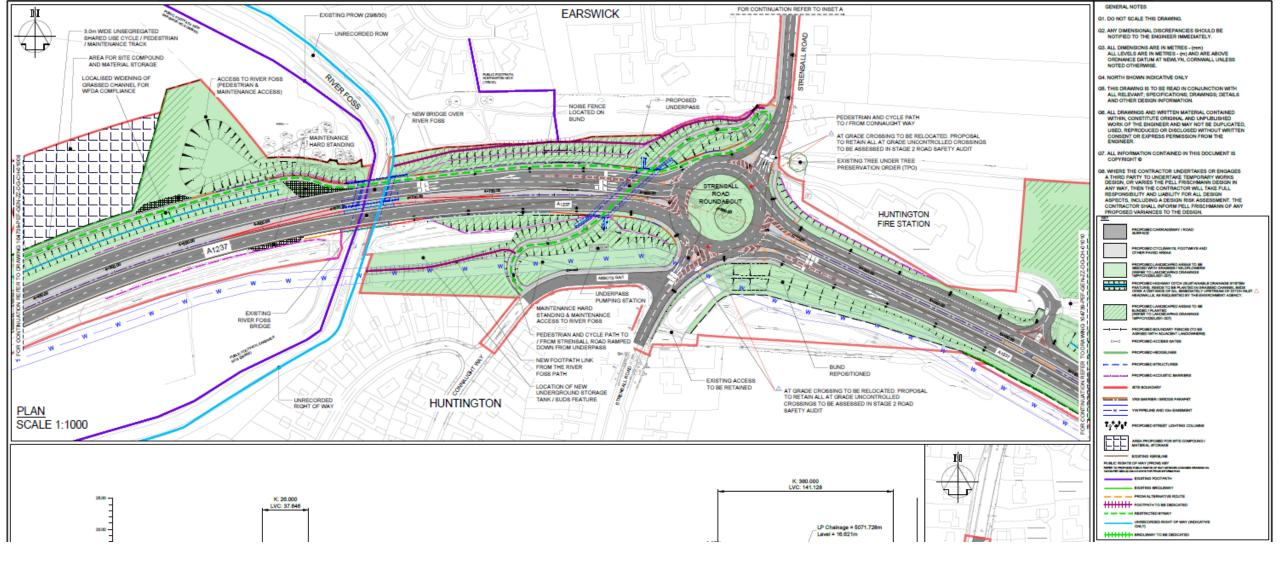


General Arrangement Sheet 8 (Extract) – Land East of Haxby Road Junction



General Arrangement Sheet 9 – Strensall Road Junction

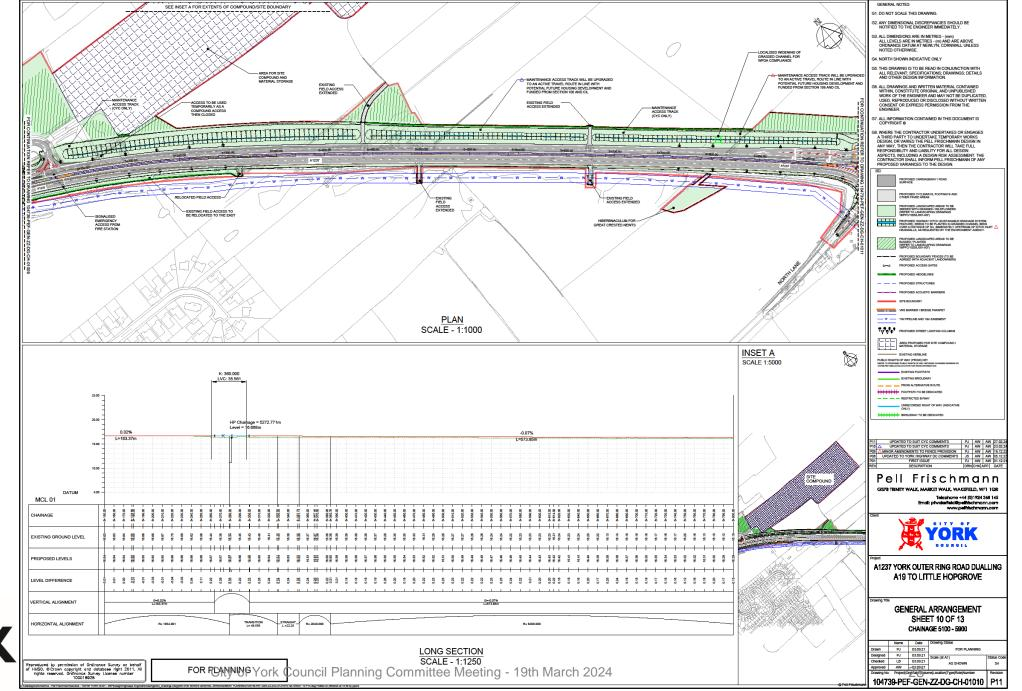




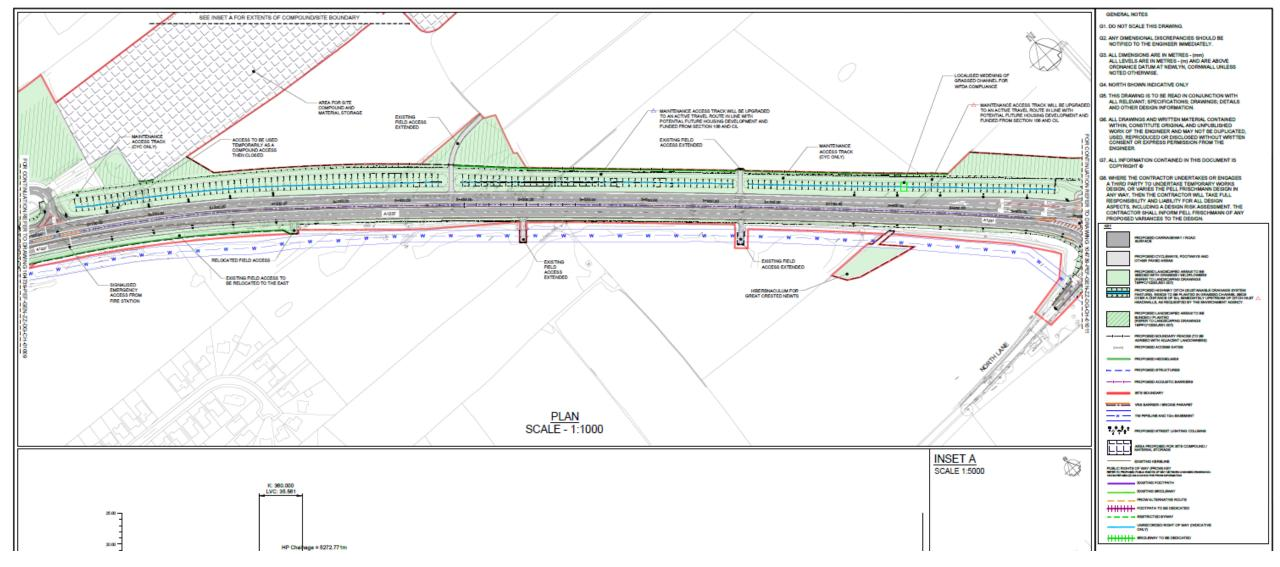
General Arrangement (Extract) Sheet 9 – Strensall Road Junction



General Arrangement Sheet 10 – Land East of Strensall Road Junction and Land West of North Lane Junction



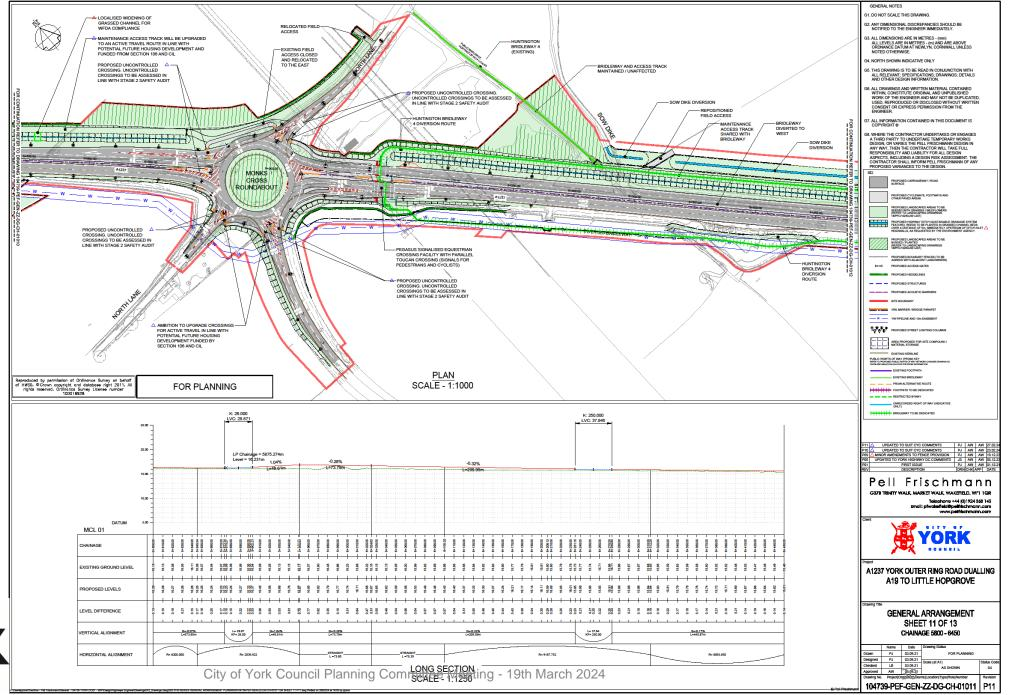




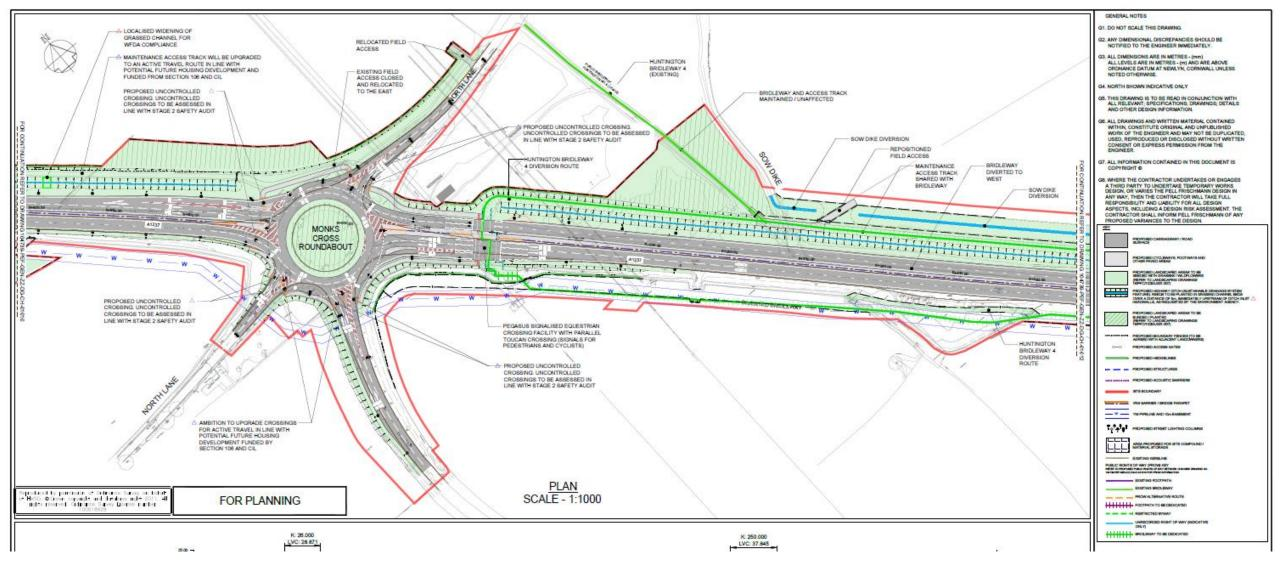
General Arrangement Sheet 10 (Extract) – Land East of Strensall Road Junction and Land West of North Lane Junction



General Arrangement Sheet 11 – North Lane/Monks Cross Link Junction



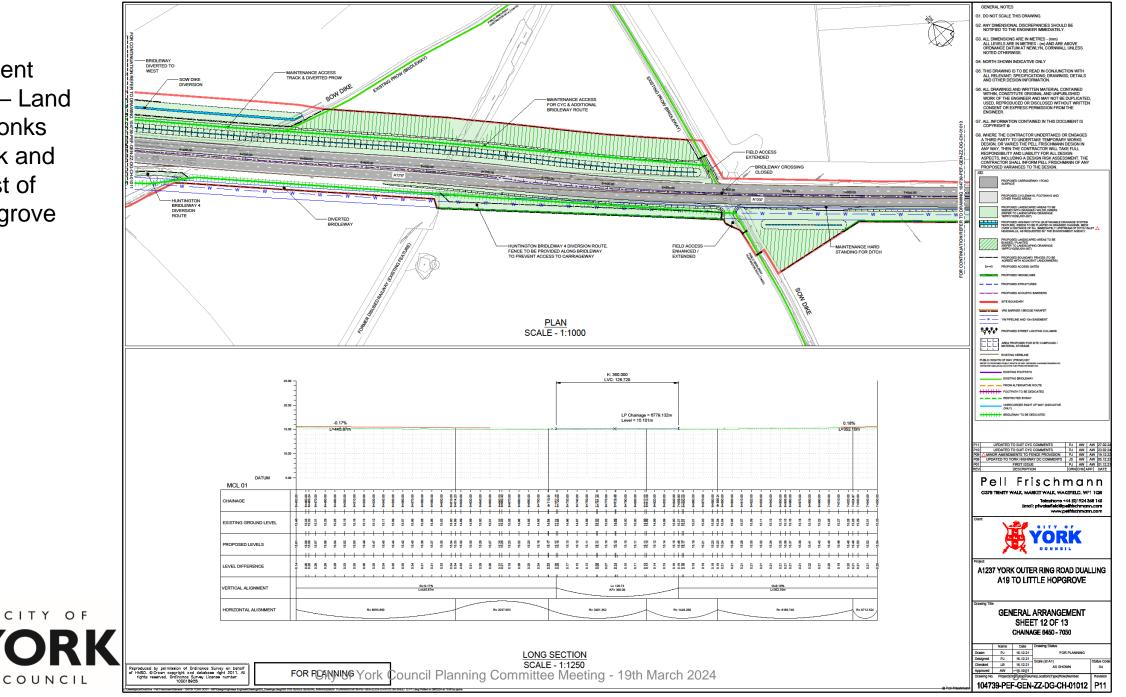


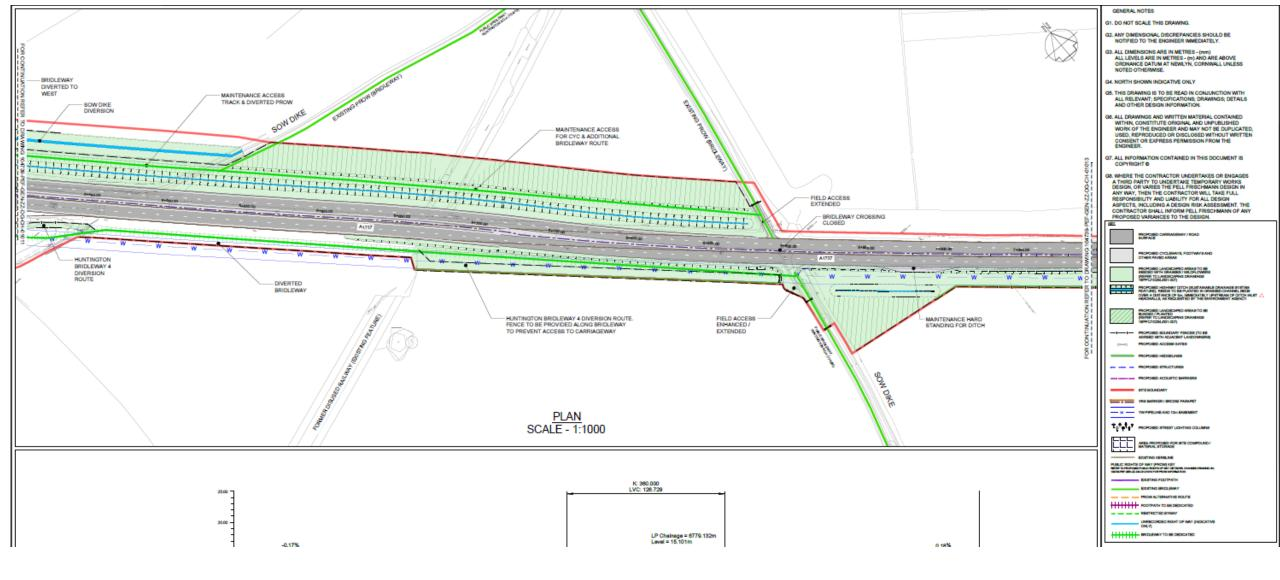


General Arrangement Sheet 11 (Extract) – North Lane/Monks Cross Link Junction



General Arrangement Sheet 12 – Land East of Monks Cross Link and Land West of Little Hopgrove

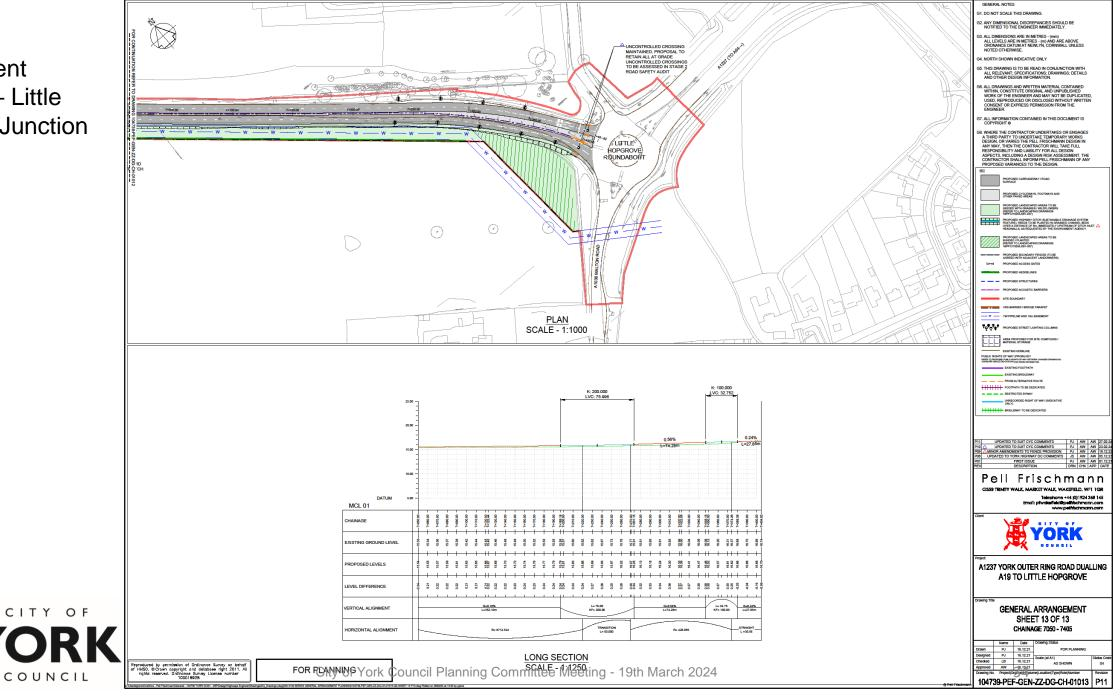


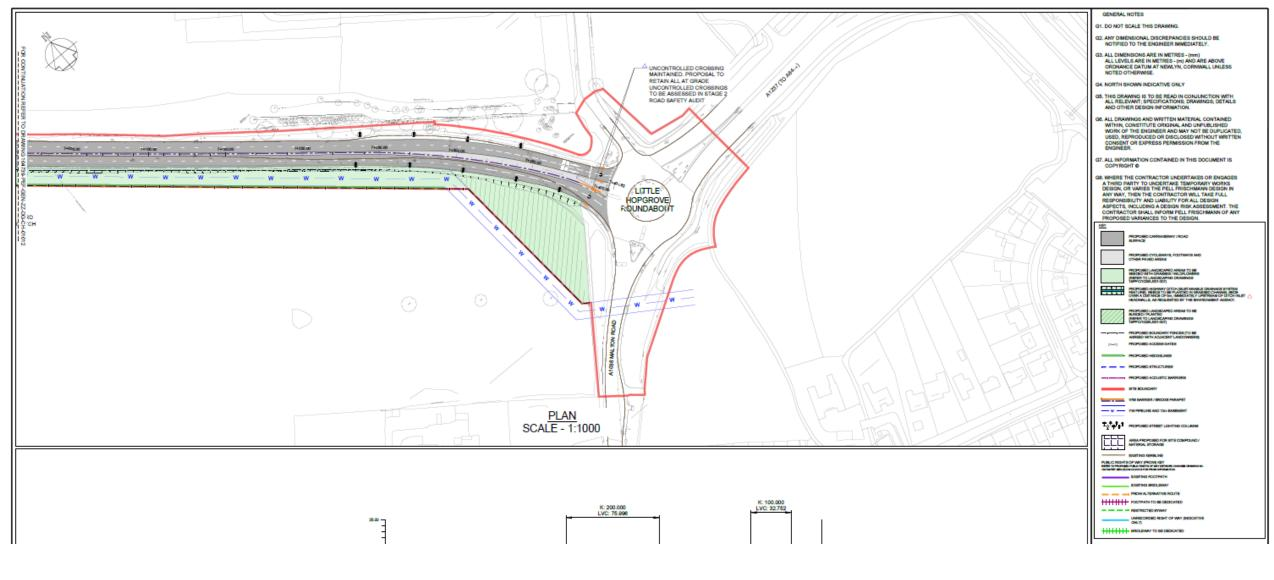


General Arrangement Sheet 12 (Extract) – Land East of Monks Cross Link and Land West



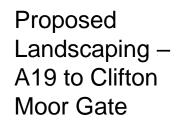
## General Arrangement Sheet 13 – Little Hopgrove Junction





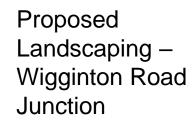
General Arrangement Sheet 13 (Extract) – Little Hopgrove Junction

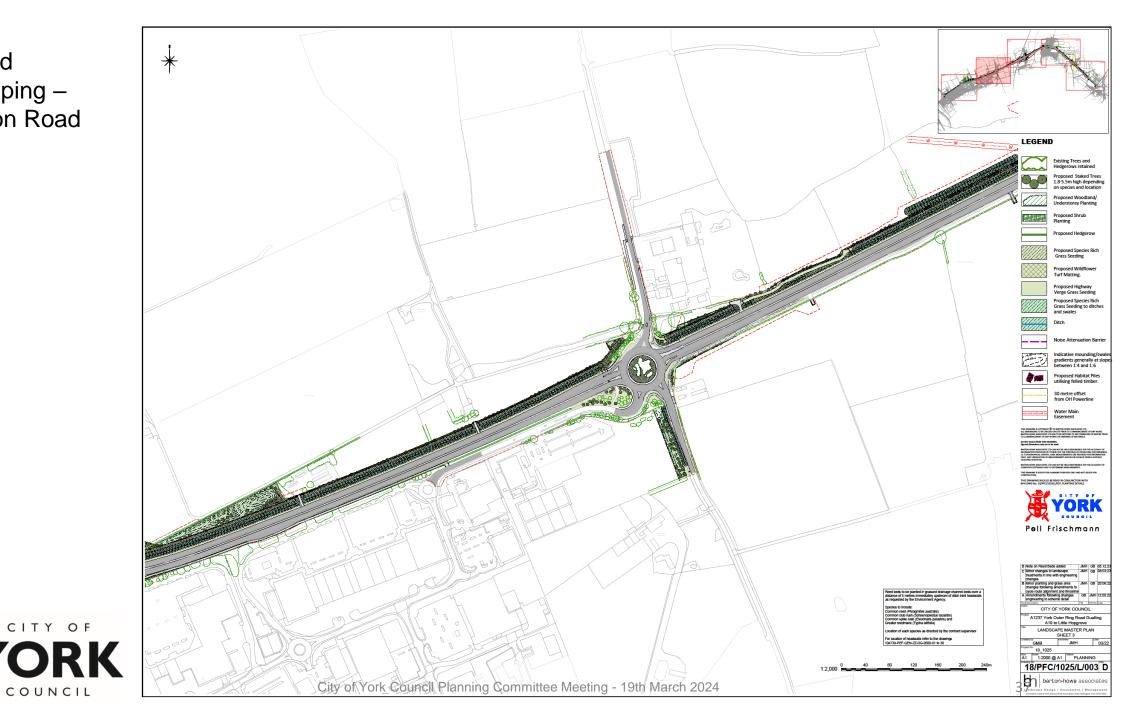












Proposed Landscaping – Haxby Road Junction





Proposed Landscaping -Strensall Road and Monks Cross Link Junctions

CITY OF

COUNCIL



Proposed Landscaping – Monks Cross Link to Little Hopgrove Junctions



